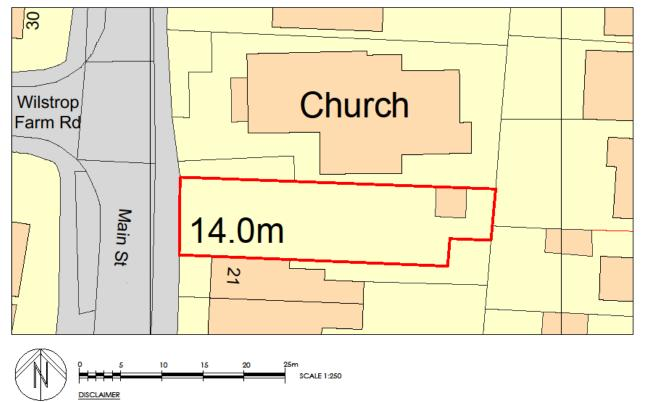


Area Planning Sub-Committee

20/02043/FUL Land To The North Of 21 Main Street Copmanthorpe

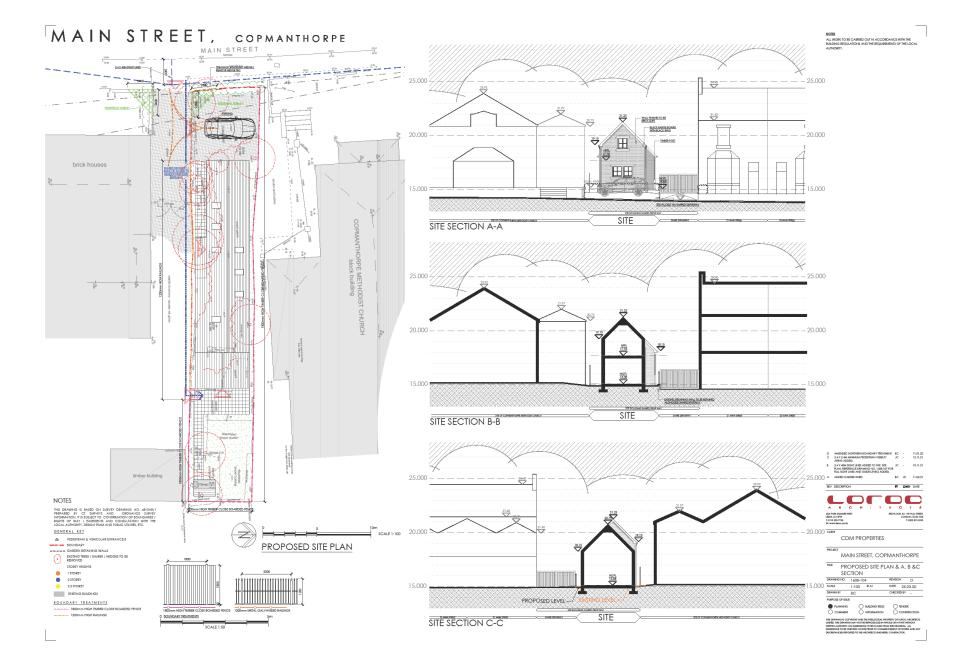
MAIN STREET, COPMANTHORPE





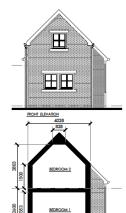
THIS DRAWING HAS BEEN REPRODUCED FROM AN ORDNANCE SURVEY EXTRACT. WE THEREFORE HOLD NO RESPONSIBILITY FOR THE INFORMATION CONTAINED WITHIN THIS DRAWING. ALL DIMENSIONS SHOULD BE CHECKED ON SITE. THE LEGAL EXTENTS OF OWNERSHIP ARE SUBJECT TO CONFIRMATION.





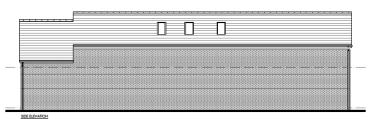
MAIN STREET, COPMANTHORPE



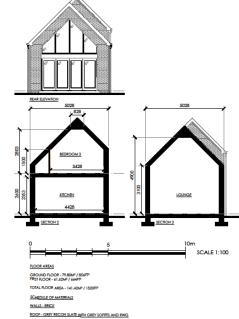


SECTION 1

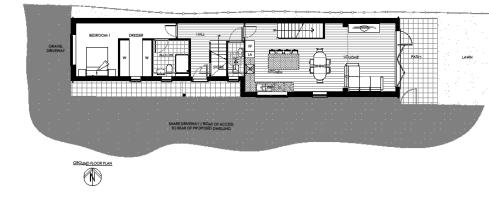





W	STORE	STORE	N.I	57	1			- -
BEDROOM 2			CALLERY LANDING	$P_{\mathbb{N}}$	ШИ́П		- 10 00 00	
	\mathbb{A}	0			BEDROOM 3	w	METADA -	VAULTED CEILING
			X X				STUDY AREA./	
RIST FLOOR PLAN				STOR	E			



WINDOWS - DOUBLE GLAZED WITH STONE HEADS & CILLS







Area Planning Sub Committee Meeting - 20 January 2022

11.01.22 10.11.21 29.03.2

0NDON, 8C2A 2 9305 875